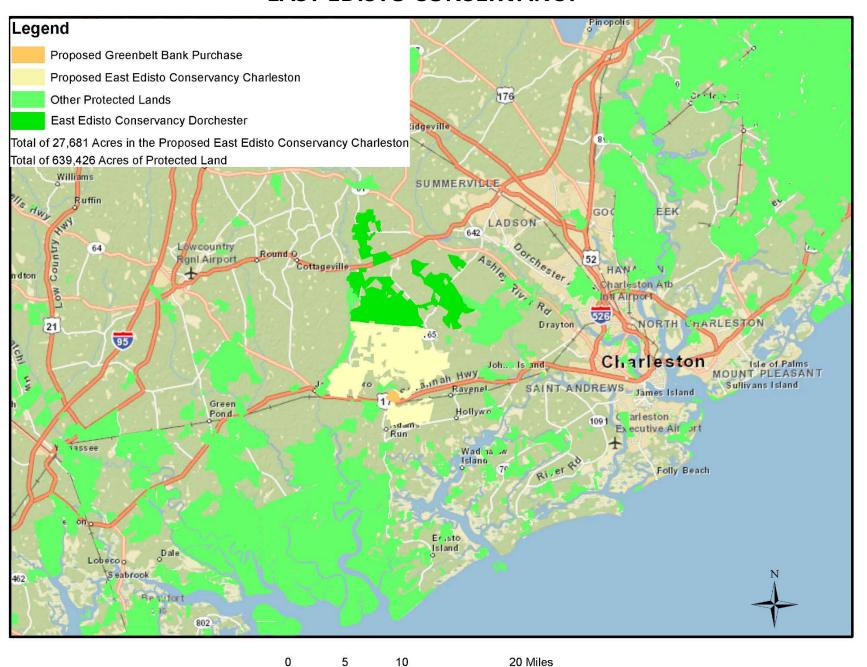
SPRING GROVE



Charleston County Planning Commission Workshop, September 16, 2015

EAST EDISTO CONSERVANCY



DCS Property & Adjacent Property:31,308 acres

Adjacent Property: 16,800 acres

• DCS Property: 14,508 acres

• 75% Property: 10,881 acres

• 25% Property: 3,627 acres

Wetlands: 847 acres

Economic Development SD: 740 acres

• Mixed-Use: 2,040 acres

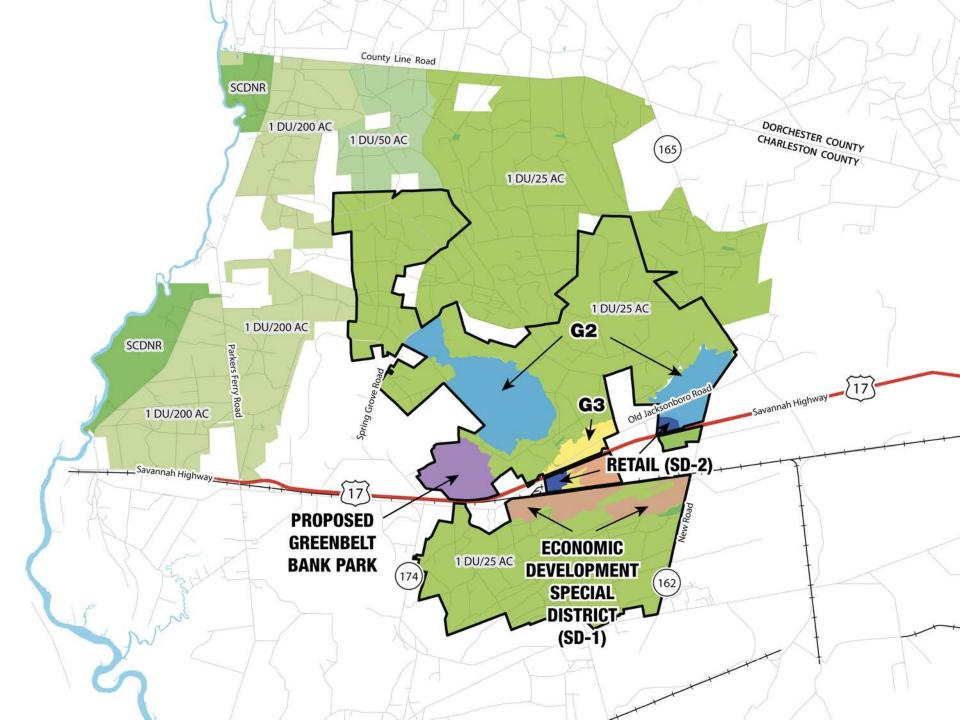
Proposed Greenbelt Bank Park:638 acres

Total Density Restricted Area:

27,681 acres



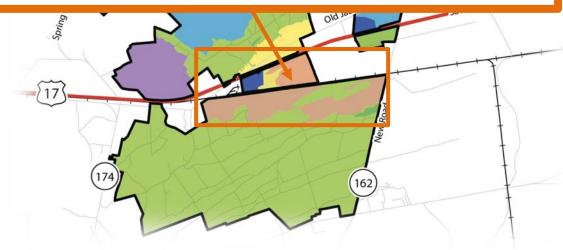






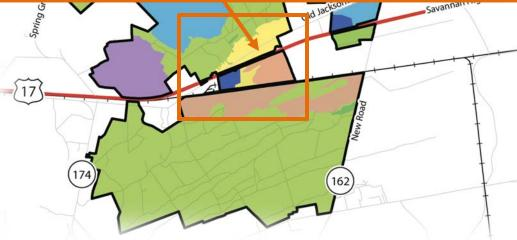
Special District 1

(Economic
Development/Business
Special District)

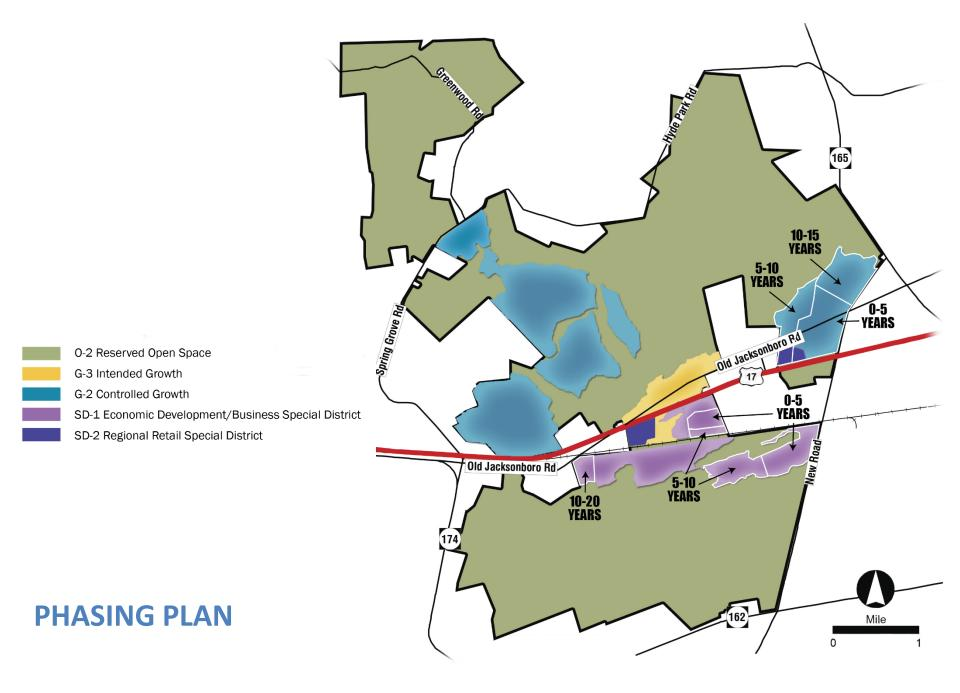




G3 SECTOR (Intended Growth)







THANK YOU



WESTROCK LAND AND DEVELOPMENT